



HE Dr. Ali Bin Masoud Bin Ali Al-Sunaidy The Minister of Commerce & Industry





Oman Geospatial Expo – 2013 Al Bustan Palace; Dec 9th -10th



Oman Geospatial Forum – 2014 Oman International Exhibition Centre; Nov 24th -25th




Oman Geospatial Forum – 2015 Sultan Qaboos University; Nov 23rd -24th



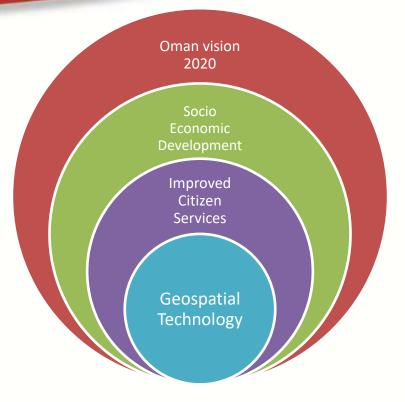
10-11 APRIL, 2017

Oman Convention Centre Muscat, Oman



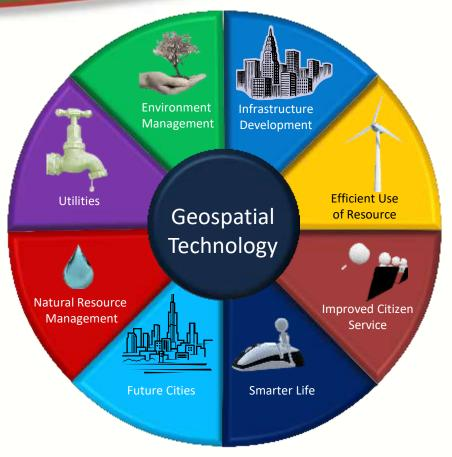
His Majesty Sultan Qaboos bin Said Al-Said



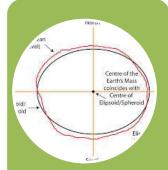


The importance of geospatial information in establishing efficient and effective e-Government processes and procedures, and lays the foundation for the development of a digitally and spatially enabled society, in accordance with the Oman Vision 2020





Geospatial technology plays an important role in many sectors and development of strategies and their assessment, implementation & monitoring.



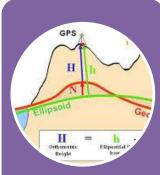
ONGD-14

Localised
Datum for
accurate
Surveys



OMANCORS NET

Offers GPS data with cm level accuracy



OMAN-GEOID

Geoid Model
enables
Orthometric
Heights



TOPO50K & 100K

Orthophotos,
Seamless
Vector data &
Topographic
Maps



OGM

Standards, Specifications, Policies

Backbone for any Geospatial Activity / Project

Sultanate of Oman has made great strides in building up its technological infrastructure and its capacity, within both the government and the private sector.





Value of Geospatial Technology in boosting Oman's Economy



THANK YOU!

National Survey Authority,
Ministry of Defence,
Bait Al Falaj, P.O. Box 113,
Muscat, P. C. 100,
Sultanate of Oman
Tel 968-24312564 · Fax 968-24312443

Email: nsaom@omantel.net.om Website: www.nsaom.org.om