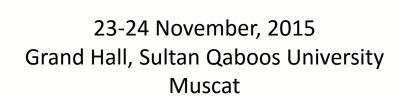


# Oman Geospatial Forum 3<sup>rd</sup> Edition









## Geo-Enabling Oman

Saleem Al-Hashmi Director of Geospatial Information

NSA Website: www.nsaom.org.om



**Presentation Outline** 

Exhibition & Workshops

Geo-Enabling Oman

Geospatial Vote of Thanks **Emerging Trends** Oman Geospatial Forum 2015 Way Forward Geospatial to make Oman in Oman Geo-enabled NSA's Role Strategic in Partnerships Geo-enabling Oman







#### Geo-Enabling Oman - Theme

- Oman is witnessing rapid urbanization and increase in population in major cities
- Due to this there has been a tremendous uptake of Geospatial Technology in major sectors like Construction, Utilities, Oil & Gas and Natural resources
- Geospatial Technology was first introduced in Oman in late 1980 but became effective since the inception of NSA in 1984
- Currently prestigious organisations in Oman like NCSI, PDO, MoH, Haya, MRMWR etc are using this technology along with NSA



## **Geo-Enabling Oman - Theme**

- To balance the development and keep it sustainable for future generation using Geospatial Technology
- Inducting Geospatial Technology in handling various challenges caused due to rapid urbanization through cost effective solutions, better decision making and improved Project management solutions
- Utilising the services of Geospatial Technology to improve quality of life citizens thereby ensuring the sustainable development of Oman

A REAL PROPERTY OF THE REAL PR





#### **Construction & Infrastructure**

Infrastructure projects planned between 2015-2017 such as Oman National Railway & Al Batinah Expressway



Oman's current 5 year plan involves infrastructure projects for Airports, Ports and highway expansion

To promote tourism in country, government has planned and initiated several projects for Hotels and Resorts







Geospatial Technology improves the mechanics and management for building new infrastructure projects by integrating design and site data, providing framework for as-built data collection and thus simplifying communications between stakeholders



Electricity

Oman's power requirements continue to rise due to urbanization and population growth

This requires increasing the generation capacity along with upgradation and technological improvements to maximize the efficiency

Geospatial Technology plays a major role in efficient operation, expansion and planning for the future





A CONTRACTOR OF CONTRACTOR OF

Sultanate of Oman Ministry of Defence National Survey Authority

Oman's economy is largely driven by industries such as Petrochemicals, Steel and Aluminum

Many world class exploration and production projects are under development, including investment in heavy enhanced oil recovery scheme

Oman government will continue to strengthen the economy by investing in Hydrocarbon industry where Geospatial Technology can play a special role to manage resources and preserving environment for future



Oil & Gas

#### Land use & Environment



Sultanate of Oman Ministry of Defence National Survey Authority

Due to extreme changes in last 40 years or so, environment factors have been affected such as human beings, flora n fauna, soil, water, air, climate, landscape, material asset and cultural heritage

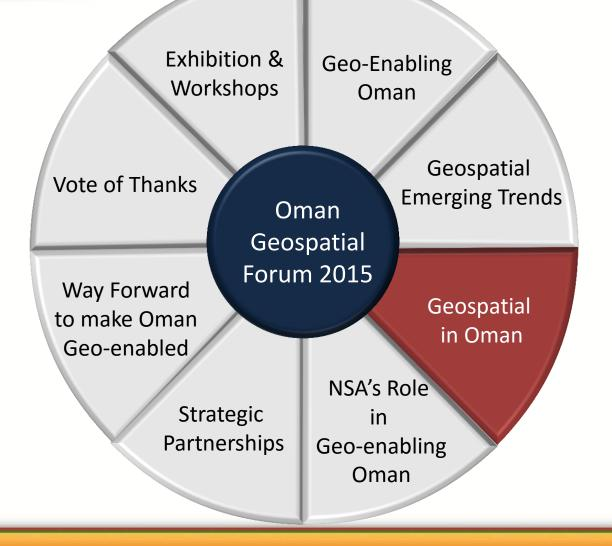
Currently environmental issues in Oman are mainly dealt within he context of nature conservation and protection

But no systematic base mapping focusing on environmental aspects has been produced considering spatial distribution

Establishment of new and a sustainable management of all protected areas seem to be an adequate proposal using Geospatial Technology is essential







•





فطارات عمانك **DMAN RAIL** 





NATIONAL CENTRE FOR STATISTICS & **INFORMATION** 



Sultanate of Oman Ministry of Transport & Communications







Many Users

- No common base-map  $\bullet$
- No common Standards for data  $\bullet$ creation and sharing
- Duplication of data and efforts  $\bullet$
- Data can not be used in combination •





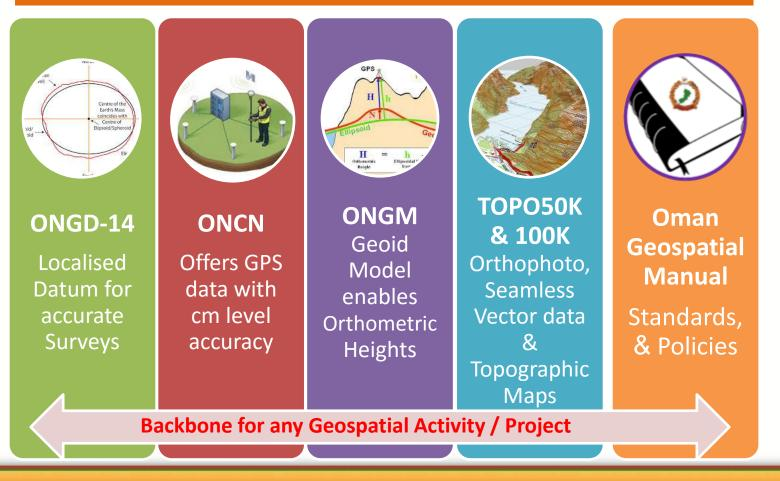


Petroleum Development Om





## **NSA's Nationwide Geospatial Footprint**



www.nsaom.org.om



#### NSA's Role in Geo-Enabling Oman- Infrastructure

#### ONGD-14

Localised Datum established to enable accurate data measurement

#### Geospatial World Forum 2014 award for technology implementation







#### NSA's Role in Geo-Enabling Oman-Infrastructure


#### **Oman National CORS Network (ONCN)**

A network of Continuous Operating Reference Stations (CORS) that will continuously record Global Positioning System (GPS) signals and provide organizations, within the Sultanate of Oman, real time as well as post-processing positioning capabilities using single GPS receivers (Rover).

Improves the Precision of GPS Collected Data This project is now under execution stage.







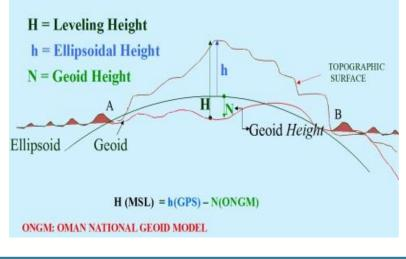


#### NSA's Role in Geo-Enabling Oman-Infrastructure

#### **Oman National Geoid Model (ONGM)**

A height modernization effort by developing a gravity network that will enable all organizations within the Sultanate of Oman to determine accurate orthometric heights. Geoid is an equipotential surface of the Earth's gravity field

This project is also under execution Stage.



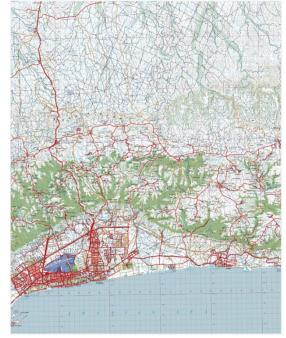


#### NSA's Role in Geo-Enabling Oman-Data Creation

#### New 50K & 100K Mapping

**Expected Completion by 2015** 

NATO STANAG rating AAOM12, highest rating in terms of currency, horizontal & vertical accuracy





Orthophoto

ТОРО100К Мар



#### ТОРО50К Мар



#### NSA's Role in Geo-Enabling Oman– Standards & Policies

Oman Geospatial Manual, Expected Completion by Mar 2016

- •Survey Licensing Policy & Process
- •Geospatial Standards Policy
- Policy for Quality Control for Survey and Data
- Survey Accreditation Policy
- •Data and Map Licensing
- Policy for Survey Infrastructure



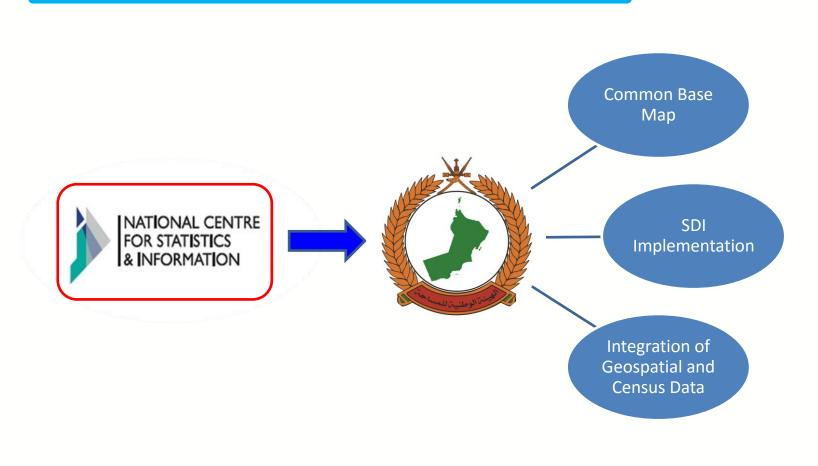
#### NSA's Role in Geo-Enabling Oman– Services

- •Custodian of Geographic Place Names
- •Assist and Control Field Survey Operations
- •Issuing flight permit and data vetting procedure
- •Nationwide Mapping and Supply of Geospatial Data
- Training and Education through Institute of Topographic Sciences



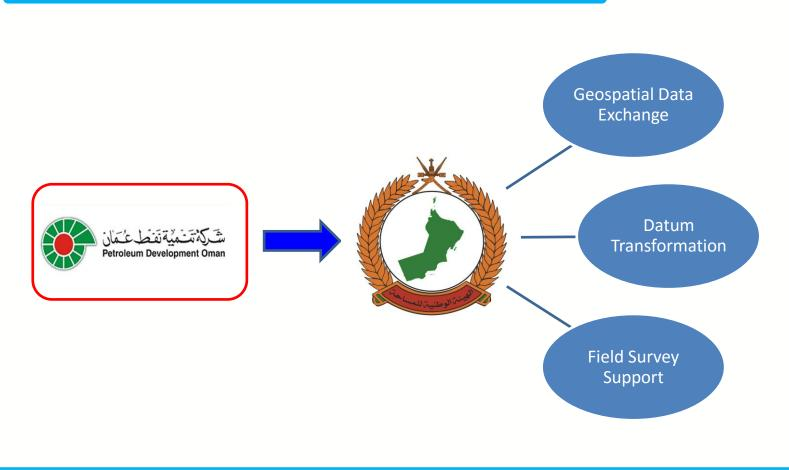


### Strategic Partnerships in Oman



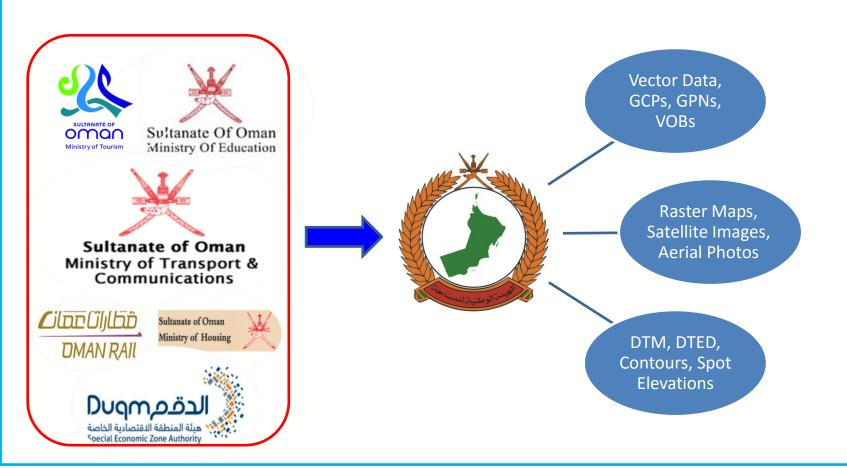


## Strategic Partnerships in Oman





## Strategic Partnerships in Oman







## Way forward to make Oman Geo-Enabled

- •Use of Common base map for Geospatial Data Production
- •Use of common standards, procedures and data model
- •Easy mechanism for Data sharing and securing
- •Use of localized datum (ONGD14)
- Empowering GIS users in Sultanate with Geospatial data & GIS technology
- •Use of Geospatial data to benefit the people of Oman



Contraction of the second seco

PLATINUM SPONSOR	GOLD SPONSER	STRATEGIC GOVT. PARTNER
NATIONAL CENTRE FOR STATISTICS & INFORMATION NCSI	SPACE MAGING MIDDLE EAST SIME	Sultan Qaboor University Sultan Qaboos University
SUPPORTING ORGANISATION	KNOWLEDGE PARTNER	MEDIA PARTNER
Oman National Hydrography Office	German University of Technology in Oman	GEOSPATIAL WORLD 🕉
CO – ORGANISER	ORGANISER	LOCAL SPONSOR
National Survey Authority	GEOSPATIAL	الورقة الثلاثية TRIFOIL







Sr	Speaker	Date & Time	Venue
1	Yousuf Al- Nabhani	23 Nov (13:30pm)	Al Fahm Stage
2	Bibhudatta Swain	24 Nov (09:00am)	Al Fahm Stage
3	Amol G Deshmukh	24 Nov (10:00am)	Al Fahm Stage
4	Ahmed Al- Wardi	24 Nov (09:00am)	Meeting Room CG-38
5	Issa Al-Balushi	24 Nov (11:30am)	Meeting Room CG-38

NSA Booth

**Technical Workshops** 

Saleem Al-Hashmi Director of Geospatial Information National Survey Authority, Ministry of Defence